

30x30 Acquisition Opportunities

Governor Newsom's Executive Order N-82-20 sets a goal for the State to protect 30% of California's lands and coastal waters by the year 2030. It is commonly known as the "30x30" (30 by 30) campaign. With more than 80 conservation and community groups supporting the Friends of Harbors, Beaches, and Parks (FHBP) Green Vision Map, opportunities exist already for preservation. In partnership with Hills For Everyone, the Green Vision Map has been segmented and lists property by property opportunities for acquisition. The 30x30 campaign would only purchase land from willing sellers. Parcels included are a minimum of 15 acres* and are shown within 18 different geographies on the existing Green Vision Map. We want the State of California to know we are organized and ready for conservation funding with 275 properties totalling more than 30,000 acres.

OVERALL MAP LEGEND

COASTAL

- 1 North (252 acres)
- 2 Central (461 acres)
- 3 Southern Central (444 acres)
- 4 South (879 acres)

URBAN

- 5 North (510 acres)
- 6 Santiago Creek (228 acres)
- 7 Central (1,352 acres)

PUENTE-CHINO HILLS

- 8 West (749 acres)
- 9 Central (7,100 acres)
- 10 East (3,821 acres)

SANTA ANA RIVER

- 11 Canyon (3,253 acres)
- 12 River (805 acres)

FOOTHILLS

- 13 North (2,623 acres)
- 15 Central (1,463 acres)

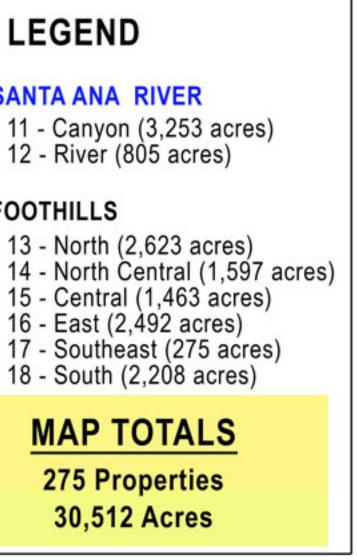
- 18 South (2,208 acres)

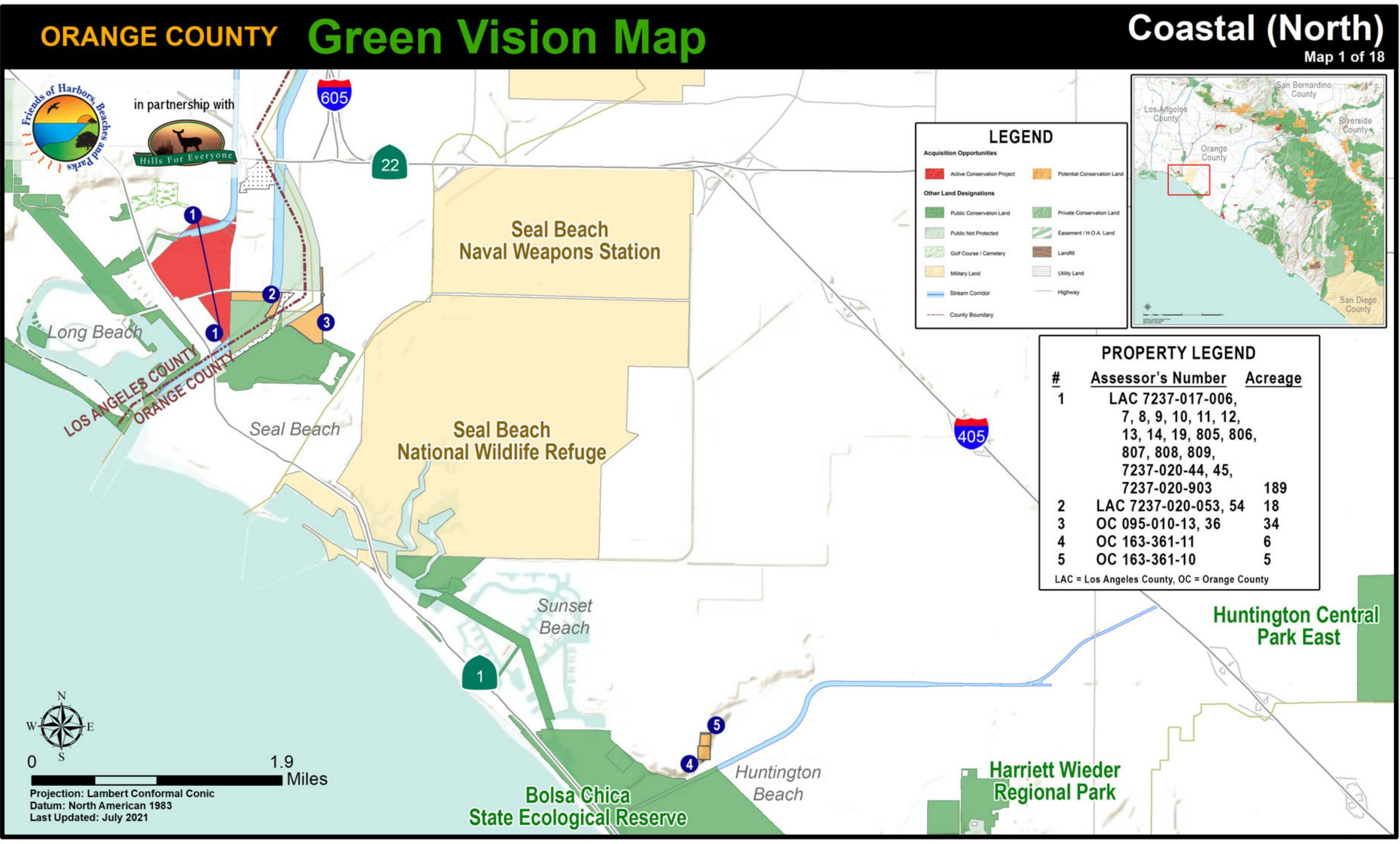
MAP TOTALS

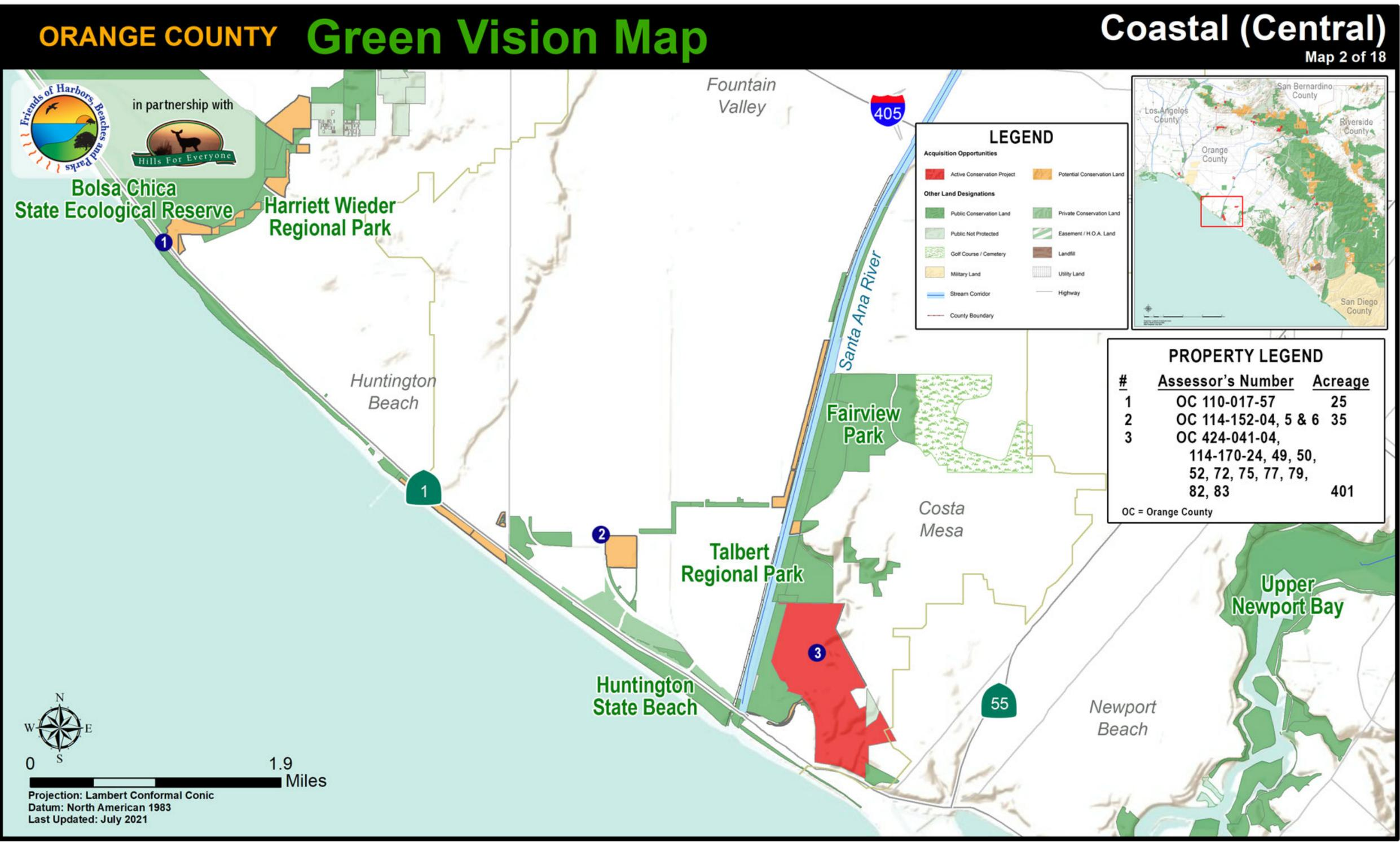
275 Properties 30,512 Acres

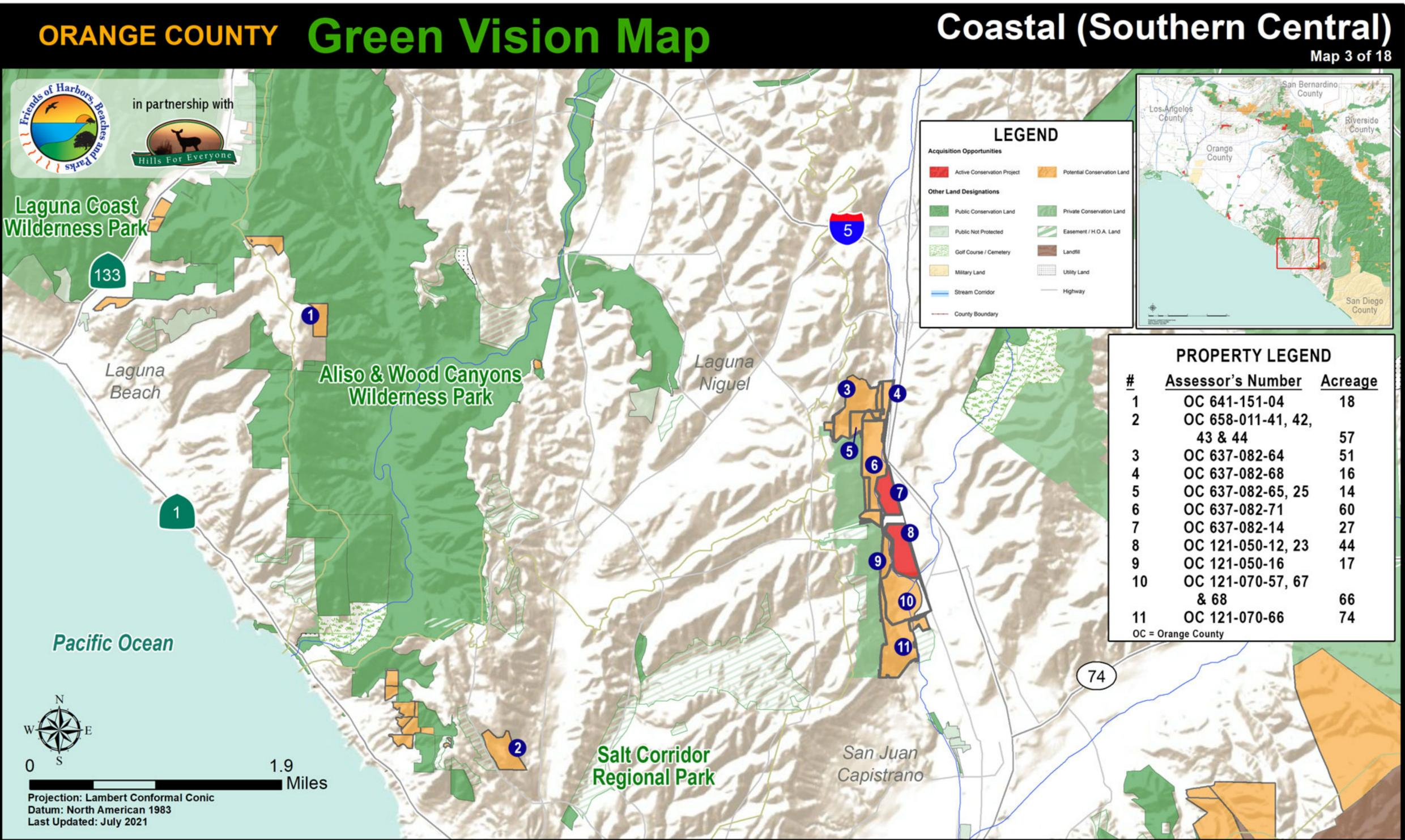


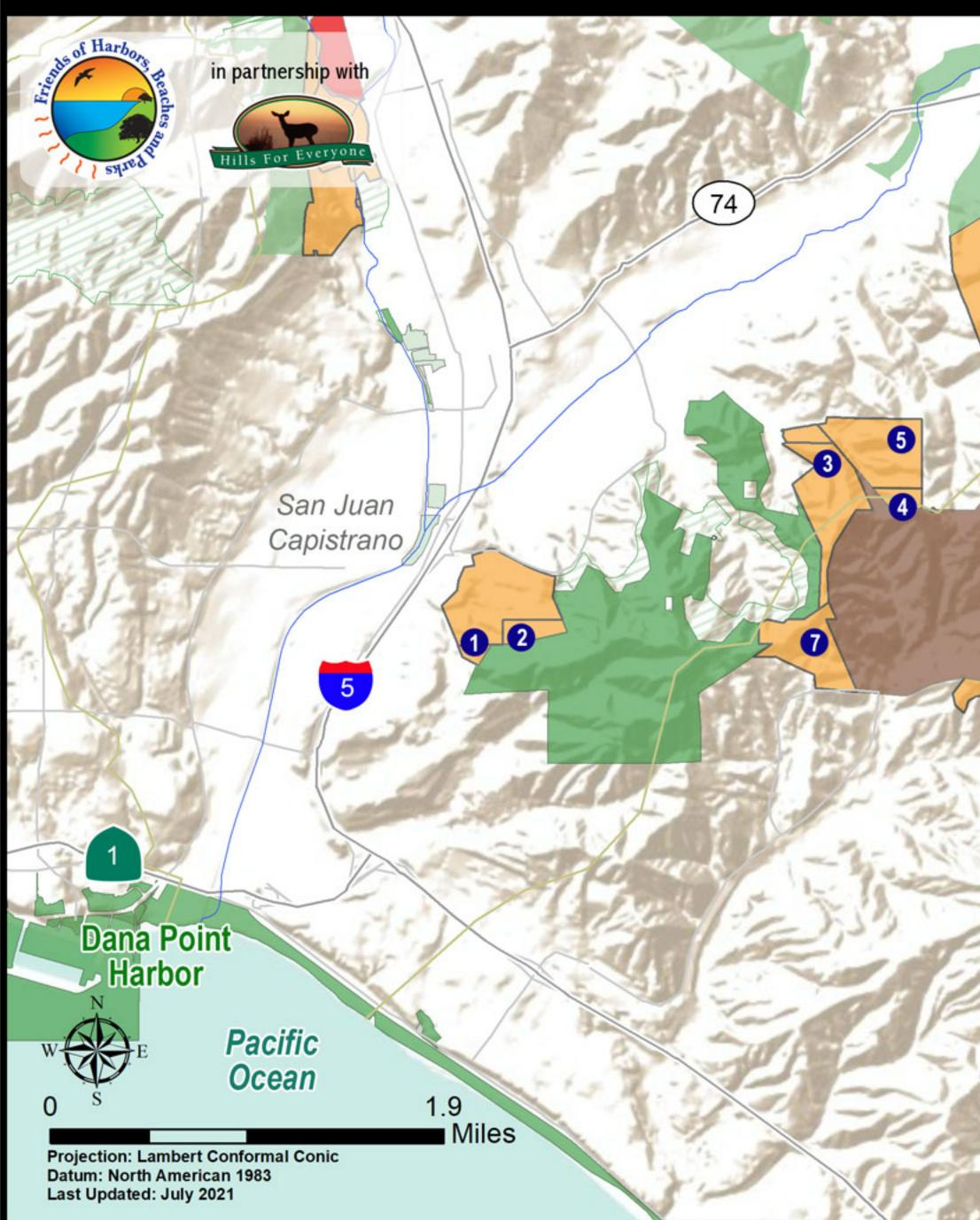
*Two exceptions to this 15-acre minimum are the final acquisitions for the Bolsa Chica Ecological Reserve. Both of which are under 15 acres, but complete the vision for protected lands in this coastal area.





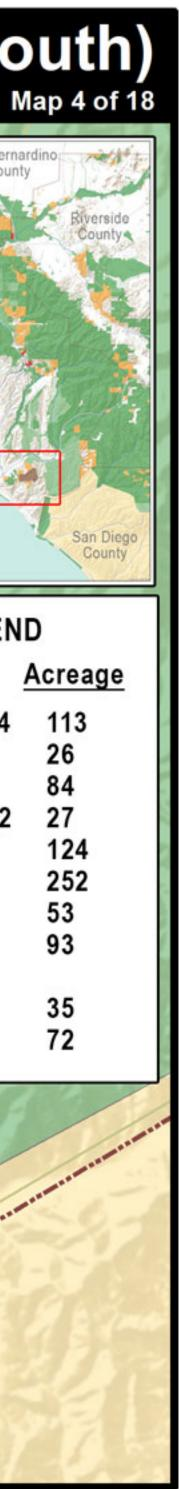


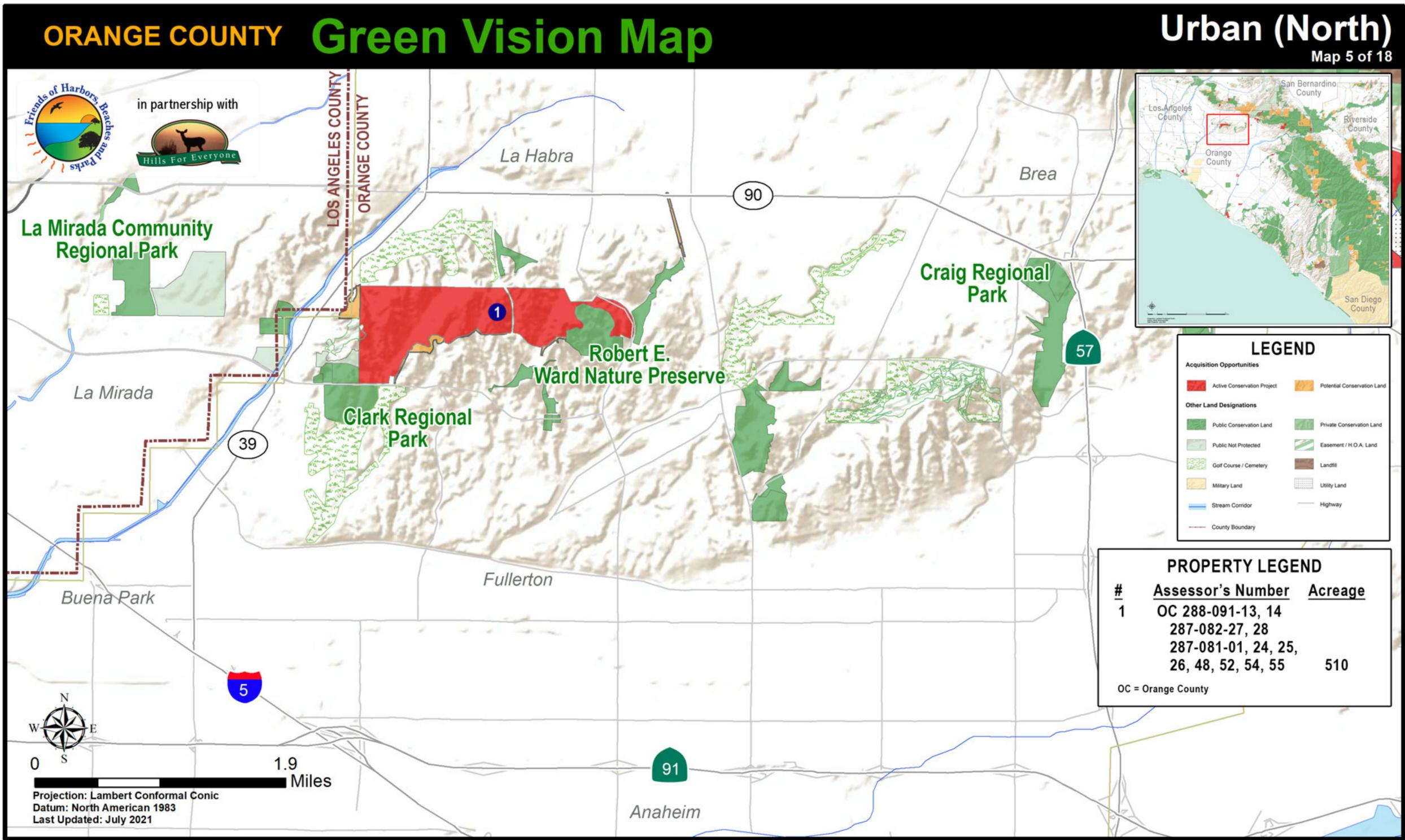


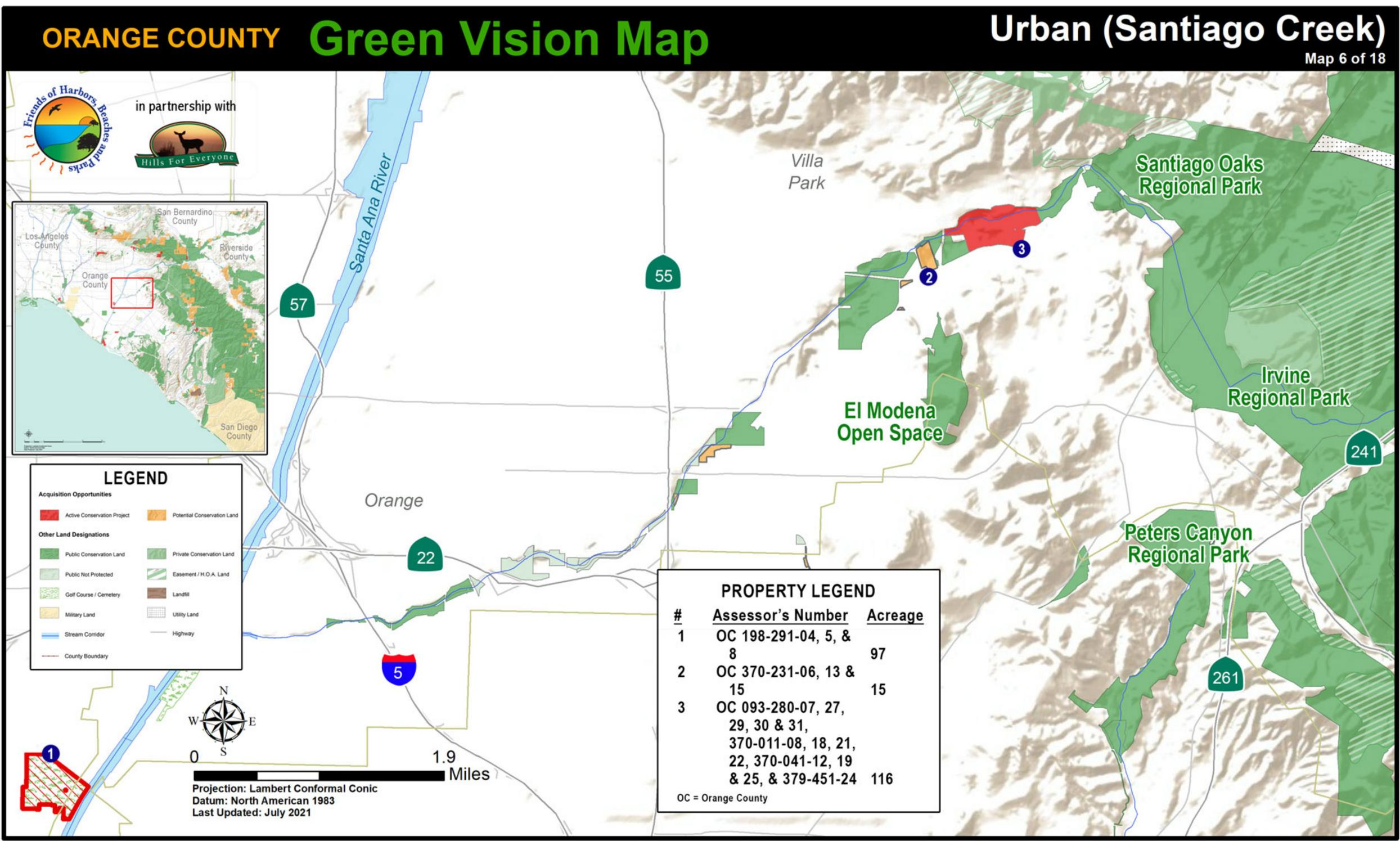


Coastal (South) Map 4 of 18

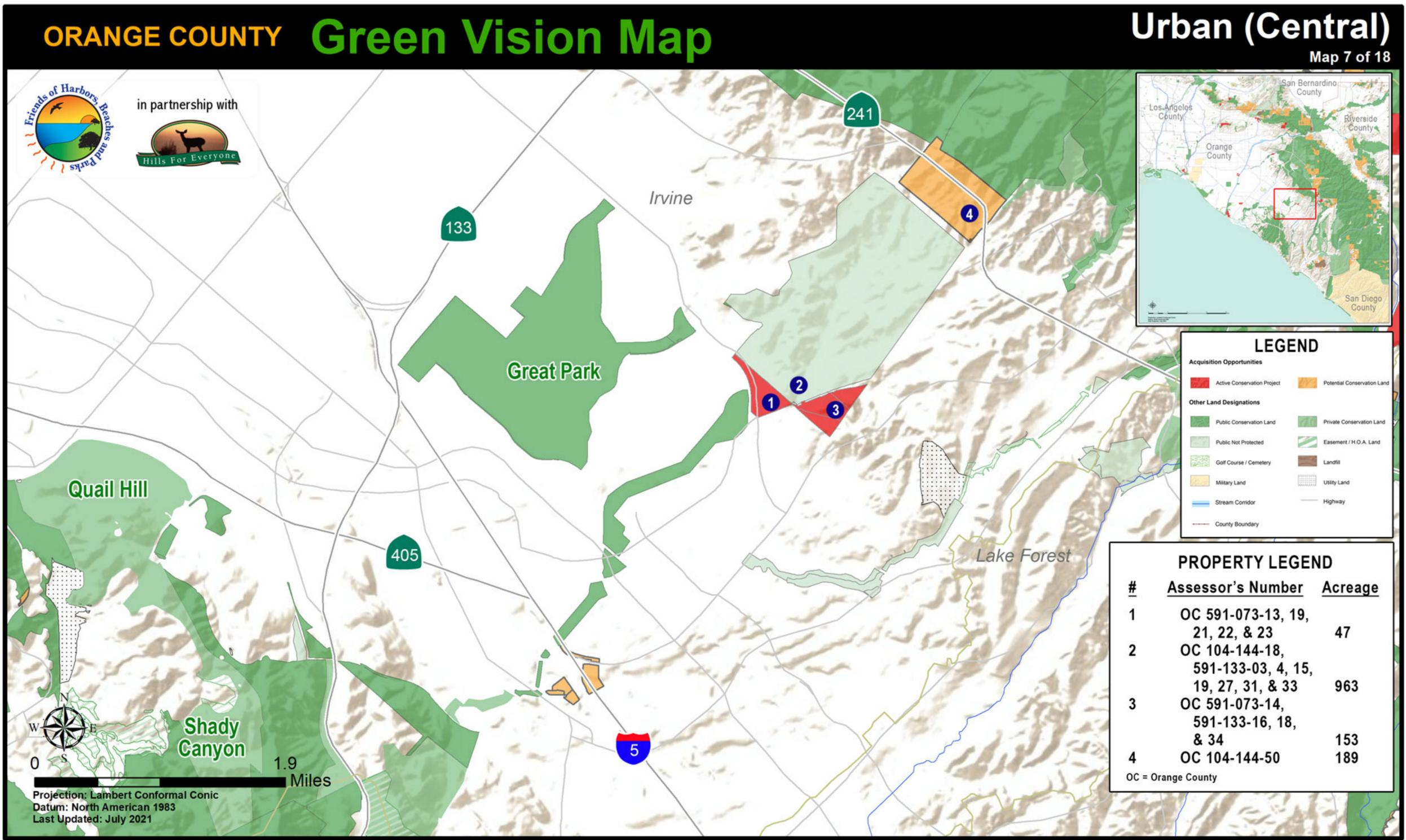
	Acquisition Opportunities Active Conservation Project Active Conservation Land Active Conservation Land	on Land
	Rancho Mission Diago Diago Diago	PROPERTY LEGEN # Assessor's Number 1 OC 666-311-03 & 04 2 OC 666-311-02 3 OC 124-140-64 4 OC 124-140-48 & 52 5 OC 664-251-15 6 OC 125-162-28 7 OC 124-081-25 8 OC 678-091-07 9 OC 701-364-01, 701-361-02 & 17 10 OC 678-092-06 OC = Orange County
San Clemente	San Onofre State Beach	Camp Pendleton

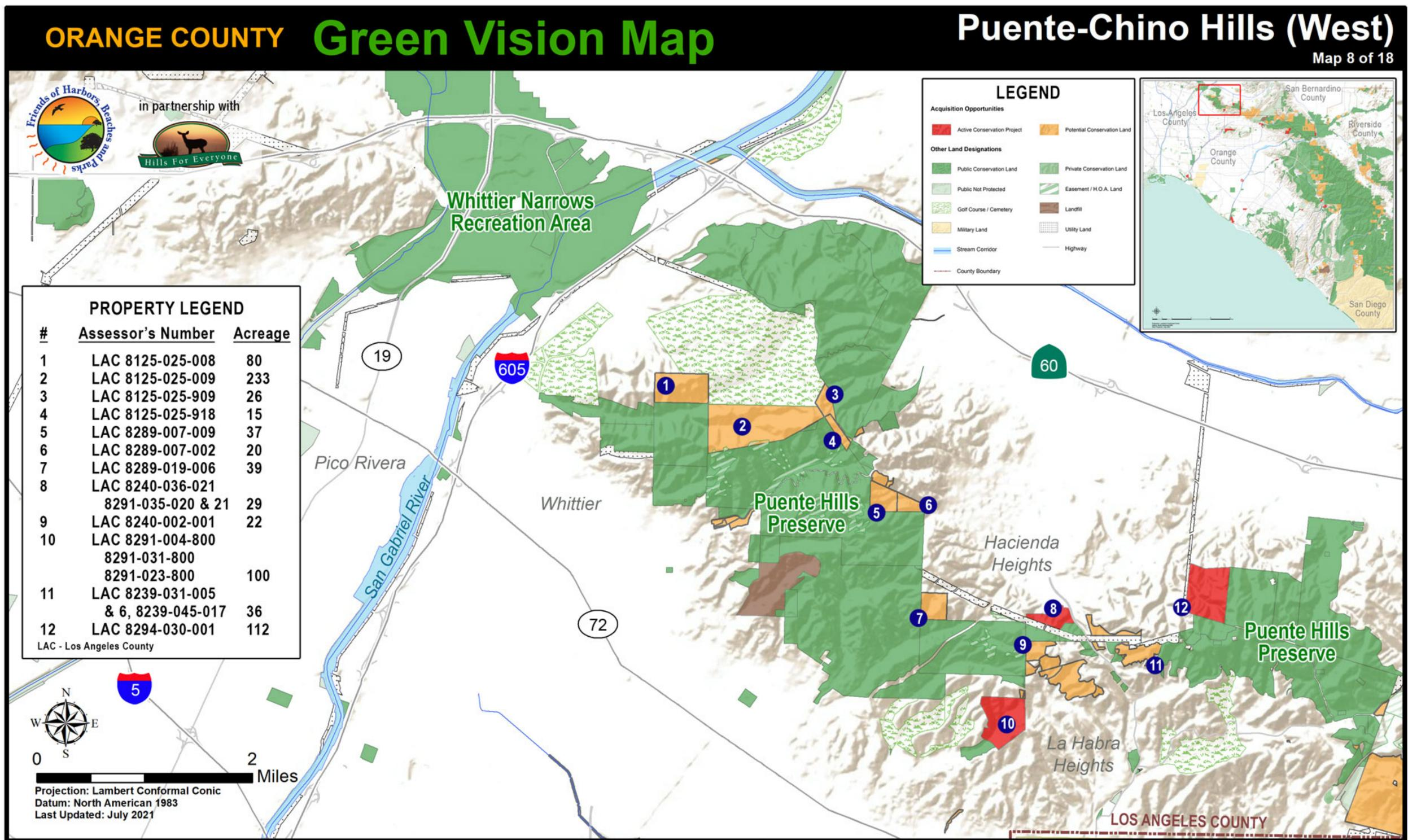


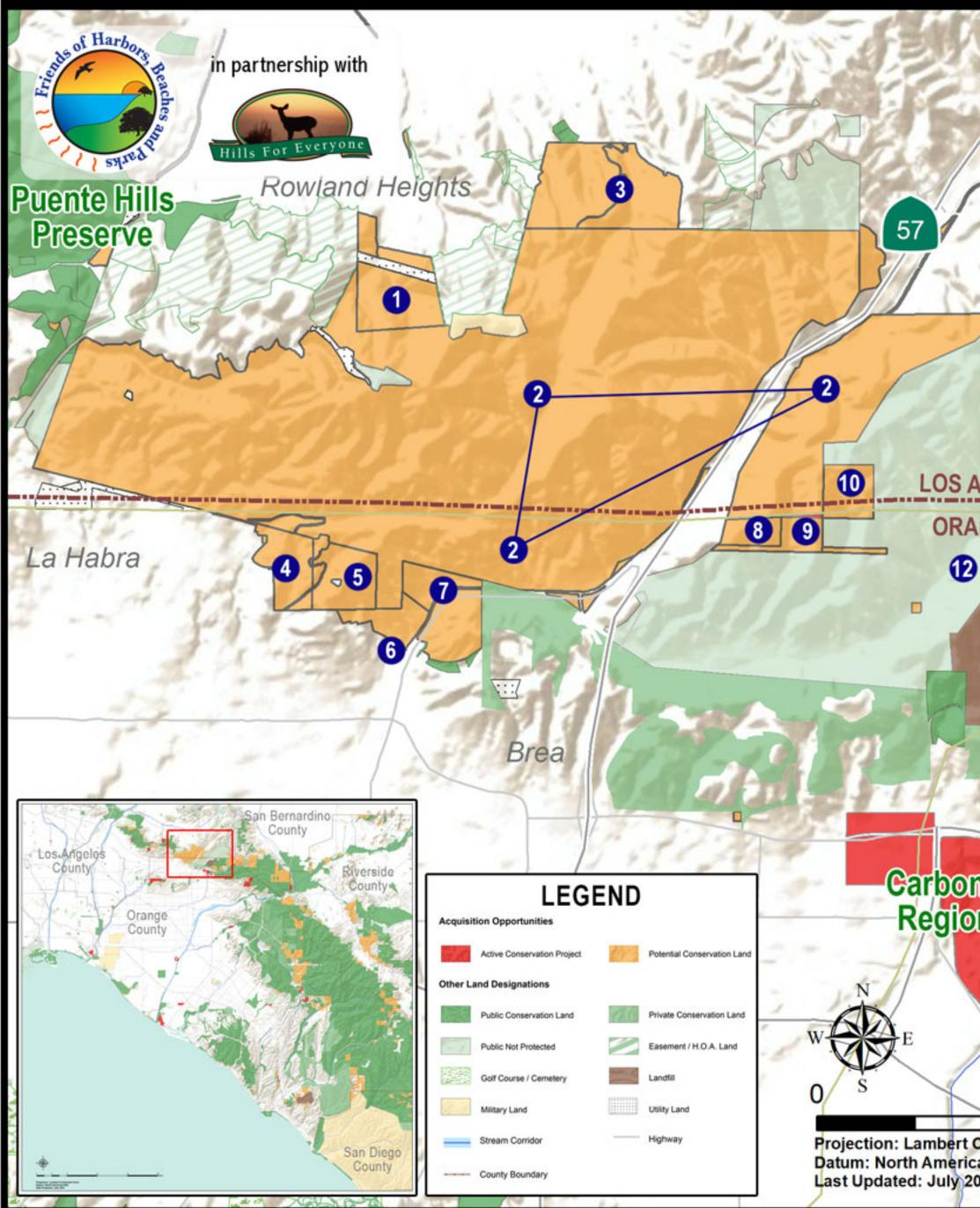






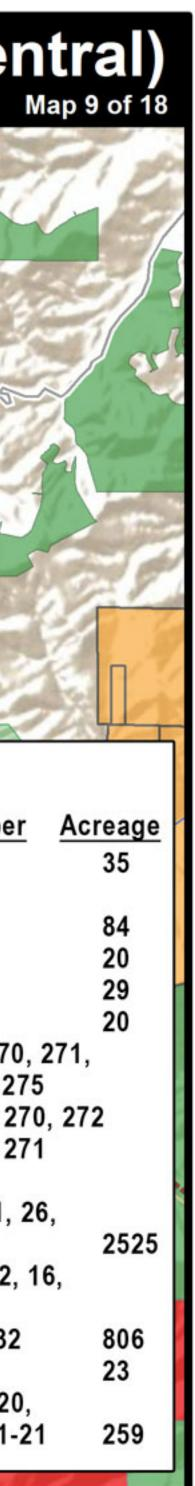


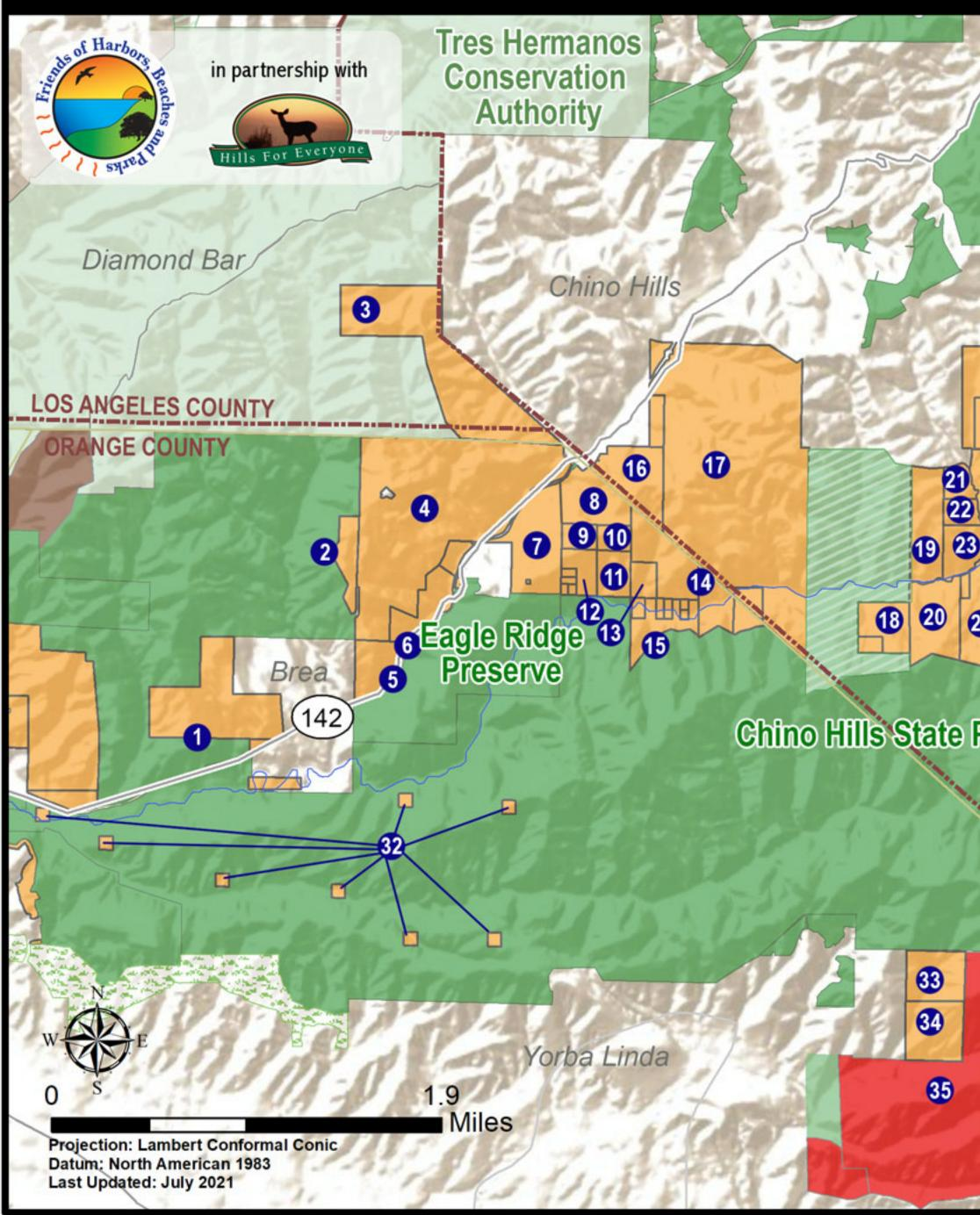




Puente-Chino Hills (Central) Map 9 of 18


Diamond Bar	Tres Herman Conservation Authority	
ANGELES COUNTY ANGE COUNTY		
2	PROPERT	Y LEGEND
Chino Hills State Park	 2 LAC 8269-001-004, 16 8269-002-002, 3, 5, 6, 24, 8269-006-002 8269-010-002, 7, 8 8269-081-001, 2, 8714-030-001, 2, 3 8714-029-001, 2, 3, 4, 5, 6 & OC 304-151-05, 10, 12, 17, 18, 69, 304-171-03, 06, 08, 306-011-01, 3, 12, 306-012-12, 13, & 306-012-12, 13, & 306-013-01, 306-21-05 3,000 3 LAC 8269-004-008 123 	# Assessor's Number 6 OC 304-151-60 7 OC 304-151-59 306-012-24 306-021-03 9 OC 306-021-06 10 OC 306-021-19 11 LAC 8714-026-270 272, 273, 274, 27 8714-027-007, 27 8714-028-270, 27 0C 308-031-21, 2 28, 29 12 OC 306-021-01, 2, 17, 18, 21 & 308-031-24 & 32 308-031-24 & 32
t Conformal Conic ican 1983 2021 90	4 OC 304-151-65 49 5 OC 304-151-64 57 LAC - Los Angeles County, OC = Orange County	13 OC 308-041-05 14 OC 308-011-19, 20 21, 22, 308-021-2
		A REPORT OF A REPO





Puente-Chino Hills (East)

	7			J.	San Bern Coun
	27	LEGE	ND	Los	ngeles
	1 1	Acquisition Opportunities		C	bunty
articles -		Active Conservation Project	Potential Conservation I	and	Orange
and a start of the	N. A.	Other Land Designations		2	County
	~J	Public Conservation Land	Private Conservation La	Ca .	
	- 1 - 5	1			
	10	Public Not Protected	Easement / H.O.A. Lanc		A FREE A
	- Al	Golf Course / Cemetery	Landfill		CAL /
Set Merry Property	5	Military Land	Utility Land	N	
		Stream Corridor	Highway		-
27		County Boundary			
	See L			- ÷	
26 28		PROPERTY LEG	GEND	Barries John St.	
ER!	ц ,			щ	Assesses and Muumber
25		ssessor's Number	Acreage	<u>#</u>	Assessor's Number
		C 315-011-02	113	19	SBC 1033-021-04 & 5
		C 315-081-09	26	20	SBC 1033-021-06
		AC 8714-027-002, 3		21	SBC 1033-031-03
15 DR IS I A MARCAN	4 C	C 315-091-05, 09, 1	4.3 (2018) 2017	22	SBC 1033-031-02
24		12, 14	365	23	SBC 1033-031-01
		C 315-091-10	35	24	SBC 1033-031-05
		C 315-091-08	27	25	SBC 1033-031-04
		C 312-011-01	80	26	SBC 1017-262-21
Park		OC 312-021-01	79	27	SBC 1017-251-02
DEST COT		C 312-021-02	28	28	SBC 1017-251-01
		C 312-021-03	28	29	SBC 1033-041-01 8
N.AND		C 312-021-06	50	20	1033-131-10 & 14
CARE I		C 312-021-07	38	30	SBC 1017-251-09
ORANGE COUNT COUN		C 312-021-05	30	31	SBC 1030-041-03 8
GENINO	14 C	C 312-021-04,		22	1017-251-05
COUR CO.		312-051-01,	0.0	32	OC 312-011-18, 19
NTYNY	45 0	SBC 1000-161-13	82		326-011-03, 4
		C 312-041-07	62		322-031-29 332-041-24
		BC 1000-151-03	56		
	17 S	BC 1000-511-38,		22	332-051-07, 12 OC 326-031-08
and the second second		1000-162-65,		33	
and the first		1017-403-10, &	520	34	OC 326-031-07
and the second of the second sec	10 0	1033-012-16	538	35	OC 326-031-06,
	5.50 55	BC 1033-021-08	35	_	351-031-04 & 6
	LAC - Los	Angeles County, OC = Orange	e County, SBC = Sar	n Bernardin	o County
				and the second	







tills For Everyon.

Chino Hills State Park

Yorba Linda

1

1.9

Miles

Projection: Lambert Conformal Conic Datum: North American 1983 Last Updated: July 2021

Anaheim

Chino Hills State Park

91

Ð

CL.

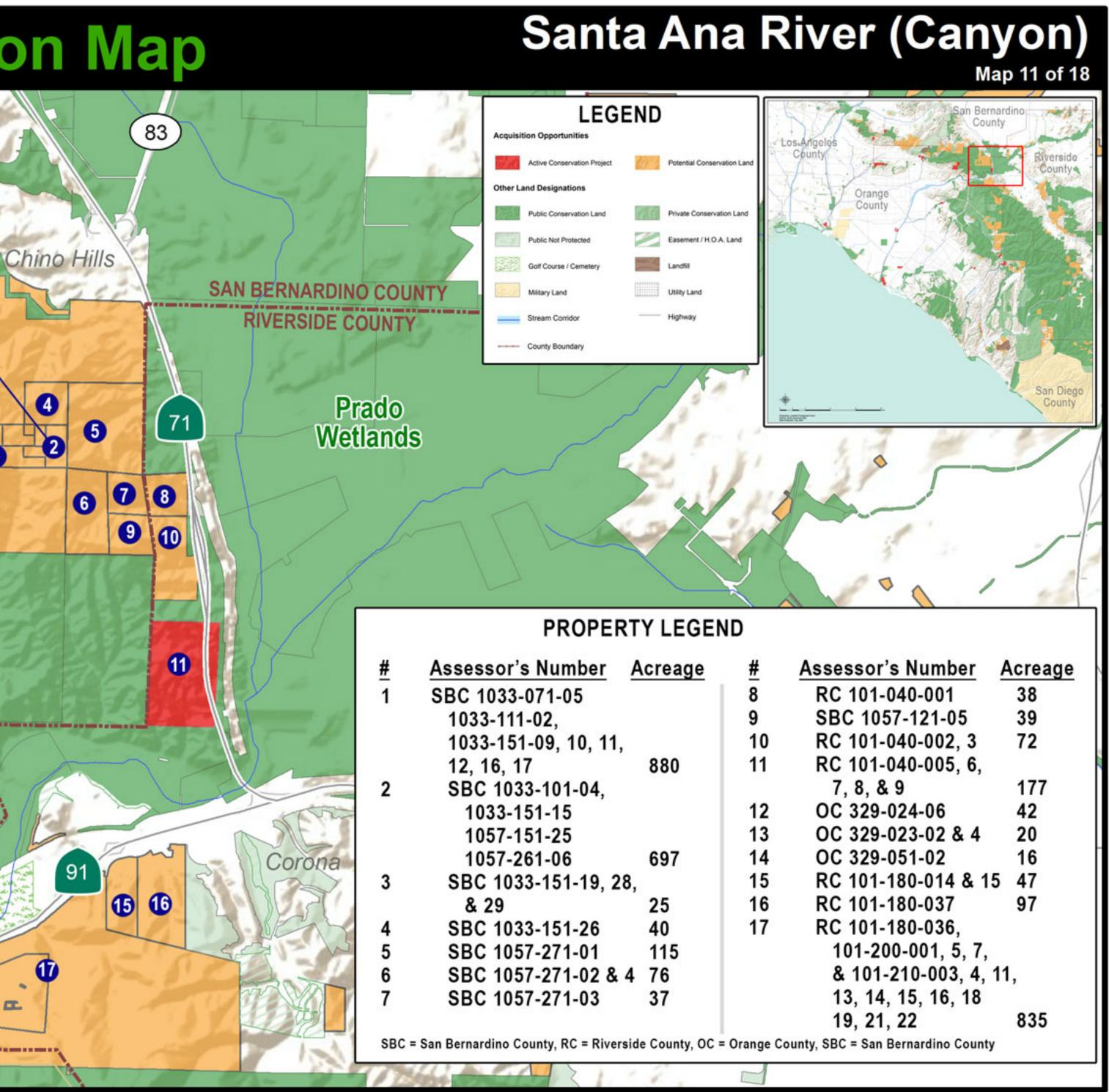
2

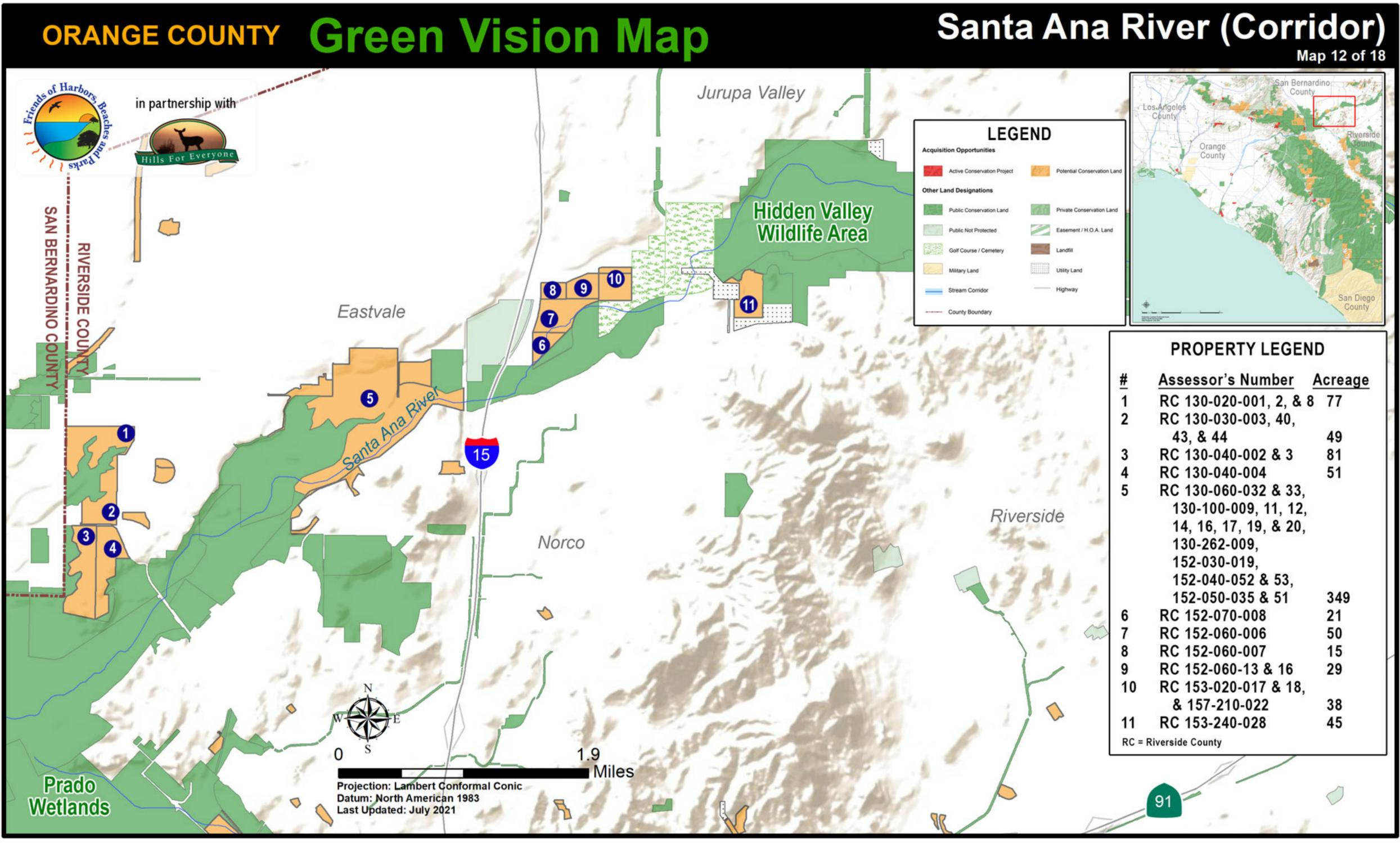
3

(4)

2

0





0



Hills For Everyone

s of Harbo

241

Irvine Ranch Open Space

U

1

1.9

Miles

6

14 15

16 17

22

23 21

4

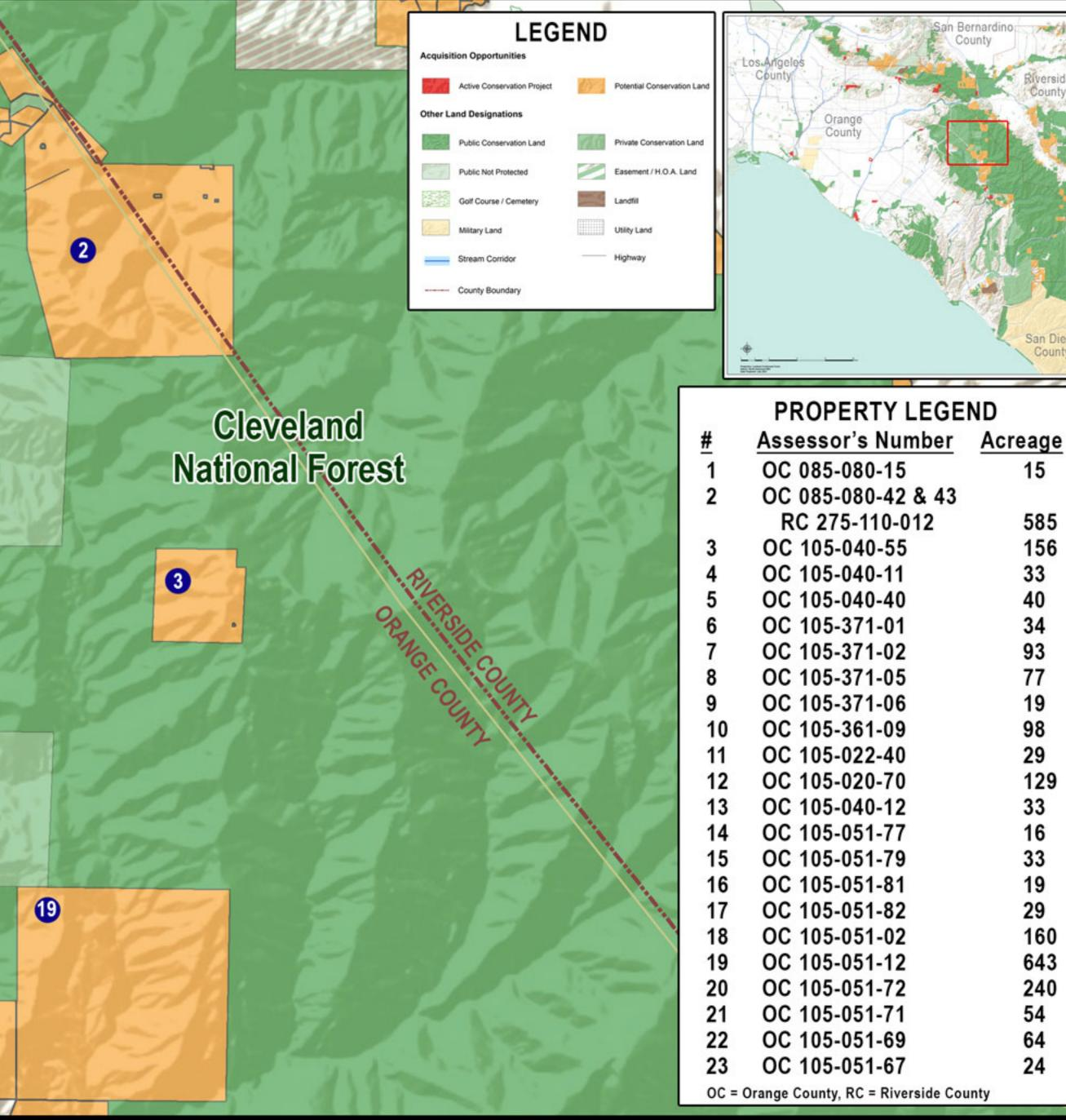
18


20

B

Projection: Lambert Conformal Conic Datum: North American 1983. Last Updated: July 2021

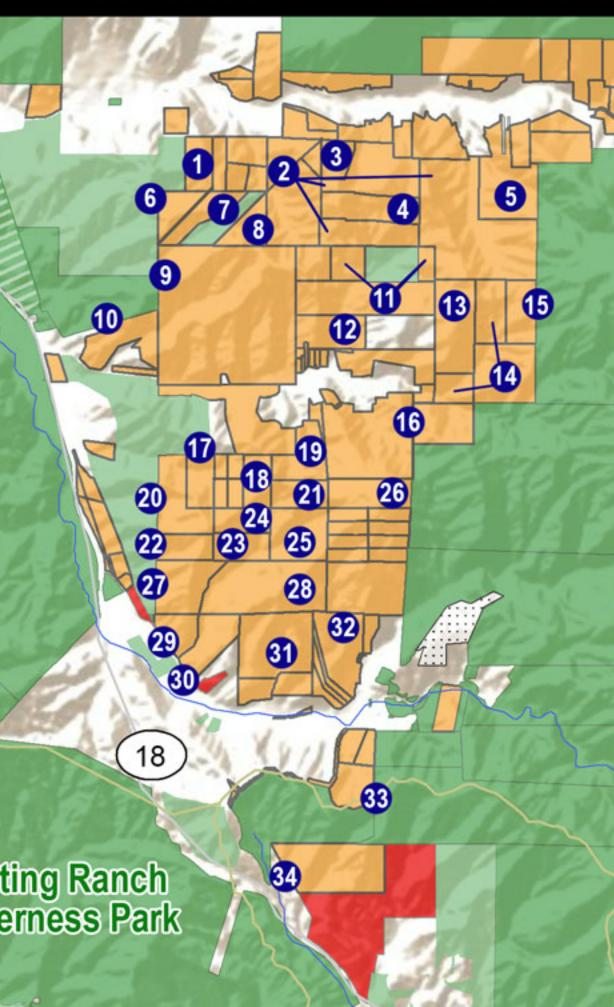
Foothills (North)







Limestone Canyon Wilderness Park



Whiting Ranch Wilderness Park

Lake

Forest

1.9

Miles

Projection: Lambert Conformal Conic Datum: North American 1983 Last Updated: July 2021

241



Trabuco

Canyon



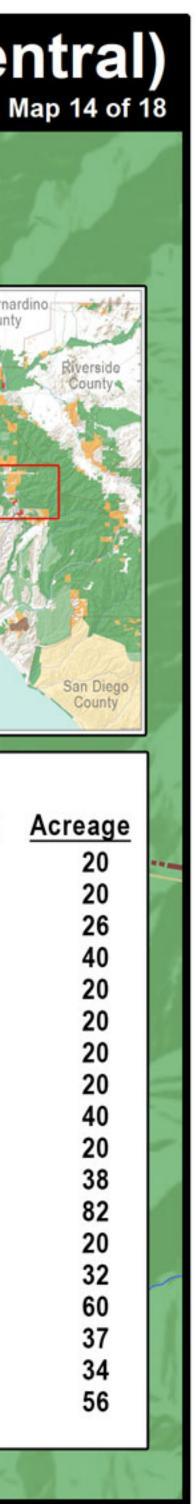
Foothills (North Central)

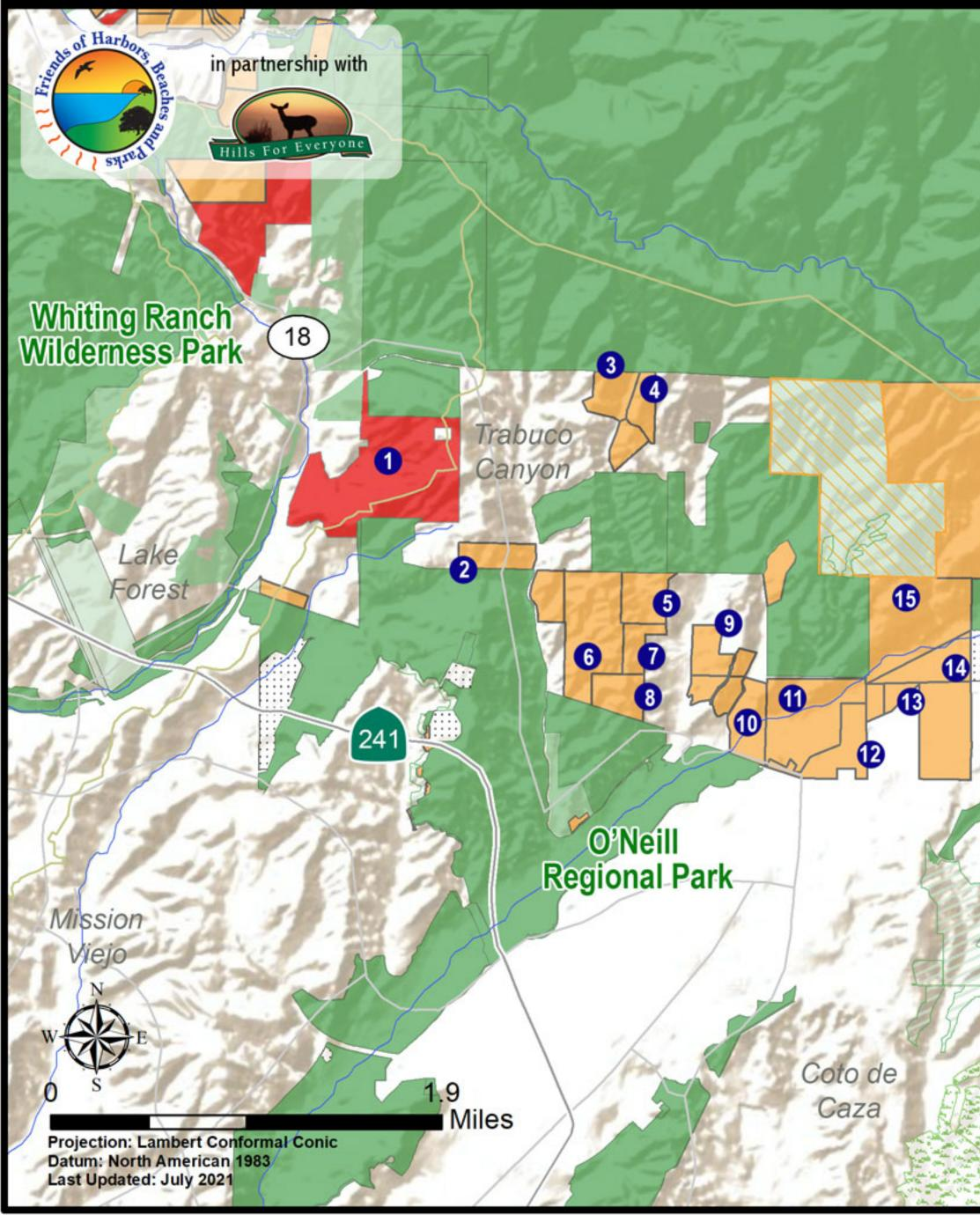
Cleveland **National Forest**

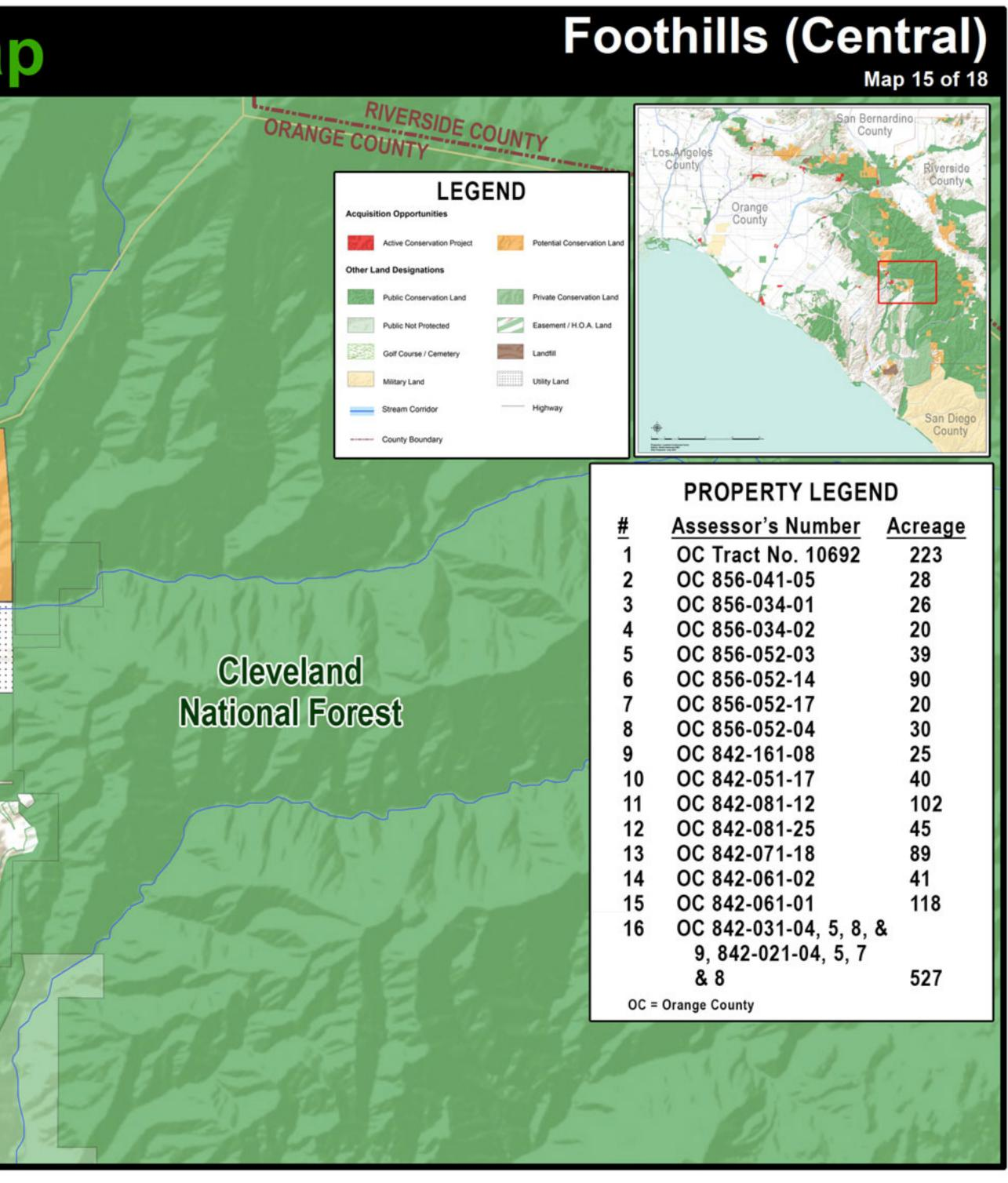


PROPERTY LEGEND

	<u>#</u>	Assessor's Number Acr	eage	<u>#</u>	Assessor's Number
	1	OC 876-011-04	20	17	OC 105-201-42
	2	OC 105-051-18,		18	OC 105-201-23
		867-011-07, 08, 11 & 18	257	19	OC 105-201-41
	3	OC 876-011-10	17	20	OC 105-201-74
	4	OC 876-011-12	20	21	OC 105-201-17
	5	OC 105-051-17	40	22	OC 105-201-26
	6	OC 876-011-17	20	23	OC 105-201-25
2	7	OC 876-011-20	20	24	OC 105-201-24
-	8	OC 876-011-15	20	25	OC 105-201-16
	9	OC 876-021-18	159	26	OC 105-201-04
	10	OC 105-201-97	36	27	OC 105-201-72
7	11	OC 876-021-04, 5, & 15	55	28	OC 105-201-73
a	12	OC 876-021-06	20	29	OC 105-202-67
	13	OC 105-051-58	60	30	OC 105-202-68
	14	OC 105-051-21, 33 & 57	80	31	OC 105-202-70
	15	OC 105-051-20	20	32	OC 867-071-04
	16	OC 105-201-06, 31		33	OC 867-021-08
		66 & 67	148	34	OC 858-011-10
2	OC =	Orange County			







16

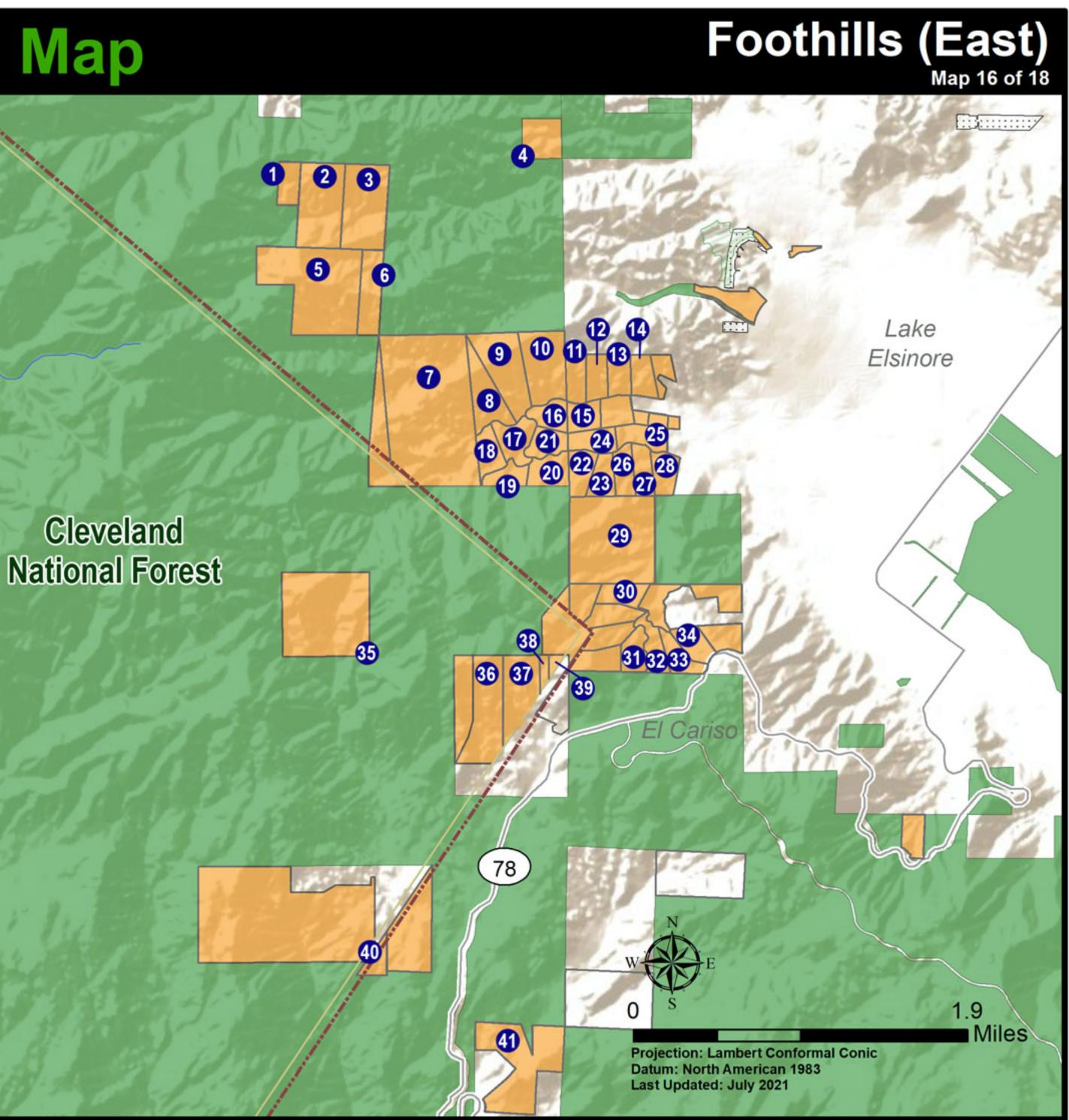
#	Assessor's Number
1	OC Tract No. 10692
2	OC 856-041-05
3	OC 856-034-01
4	OC 856-034-02
5	OC 856-052-03
6	OC 856-052-14
7	OC 856-052-17
8	OC 856-052-04
9	OC 842-161-08
10	OC 842-051-17
11	OC 842-081-12
12	OC 842-081-25
13	OC 842-071-18
14	OC 842-061-02
15	OC 842-061-01
16	OC 842-031-04, 5, 8,
	9, 842-021-04, 5, 7
	& 8
~~	a





PROPERTY LEGEND

#	Assessor's Number	Acreage	<u>#</u>	Assessor's Number	Acreage
#					
1	RC 394-130-002	20	22	RC 387-280-006	22
2	RC 394-130-003	80	23	RC 387-280-007	20
3	RC 394-130-004	80	24	RC 387-280-005	22
4	RC 394-130-009	40	25	RC 387-280-017	28
5	RC 394-130-010	147	26	RC 387-280-008	20
6	RC 394-130-011	40	27	RC 387-280-009	20
7	RC 387-020-019	275	28	RC 387-280-010	20
8	RC 387-290-003	41	29	RC 387-020-008	156
9	RC 387-290-002	62	30	RC 387-260-002	21
10	RC 387-290-001	61	31	RC 387-260-007	21
11	RC 387-270-012	21	32	RC 387-260-014	21
12	RC 387-270-011	20	33	RC 387-260-019	20
13	RC 387-270-010	20	34	RC 387-260-018	18
14	RC 387-270-009	20	35	OC 125-120-34	158
15	RC 387-270-013	20	36	OC 125-120-37	194
16	RC 387-290-004	20	37	OC 125-120-04	56
17	RC 387-290-006	29	38	OC 125-120-27	28
18	RC 387-290-007	22	39	OC 125-120-30	25
19	RC 387-290-008	24	40	OC 125-120-41,	
20	RC 387-290-009	35		RC 385-030-001 &	
21	RC 387-290-005	21		RC 385-020-001	410
OC = Orange County, RC = Riverside County			41	RC 385-260-009	114



1





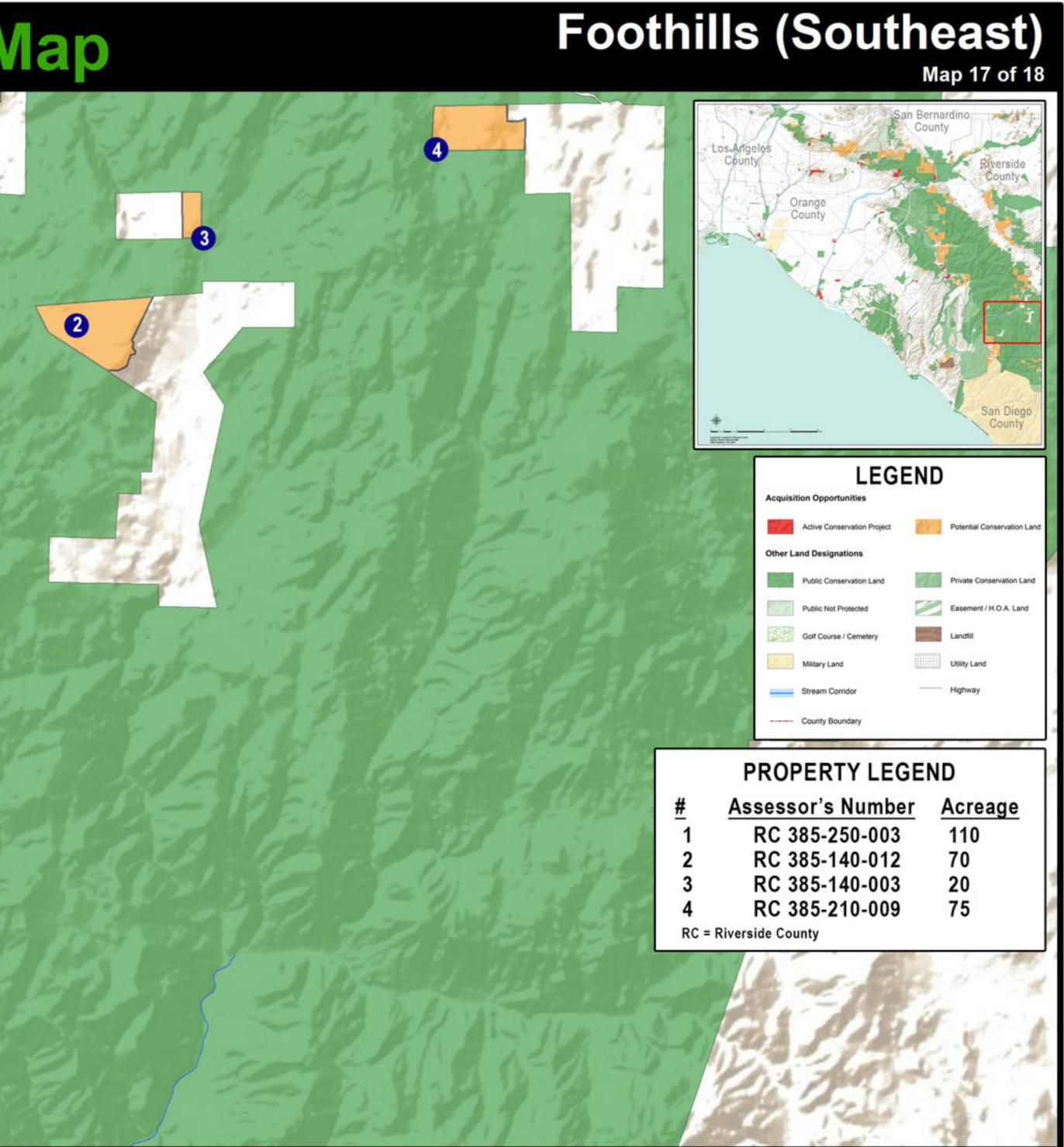




74

1.9 Miles

Projection: Lambert Conformal Conic Datum: North American 1983 Last Updated: July 2021

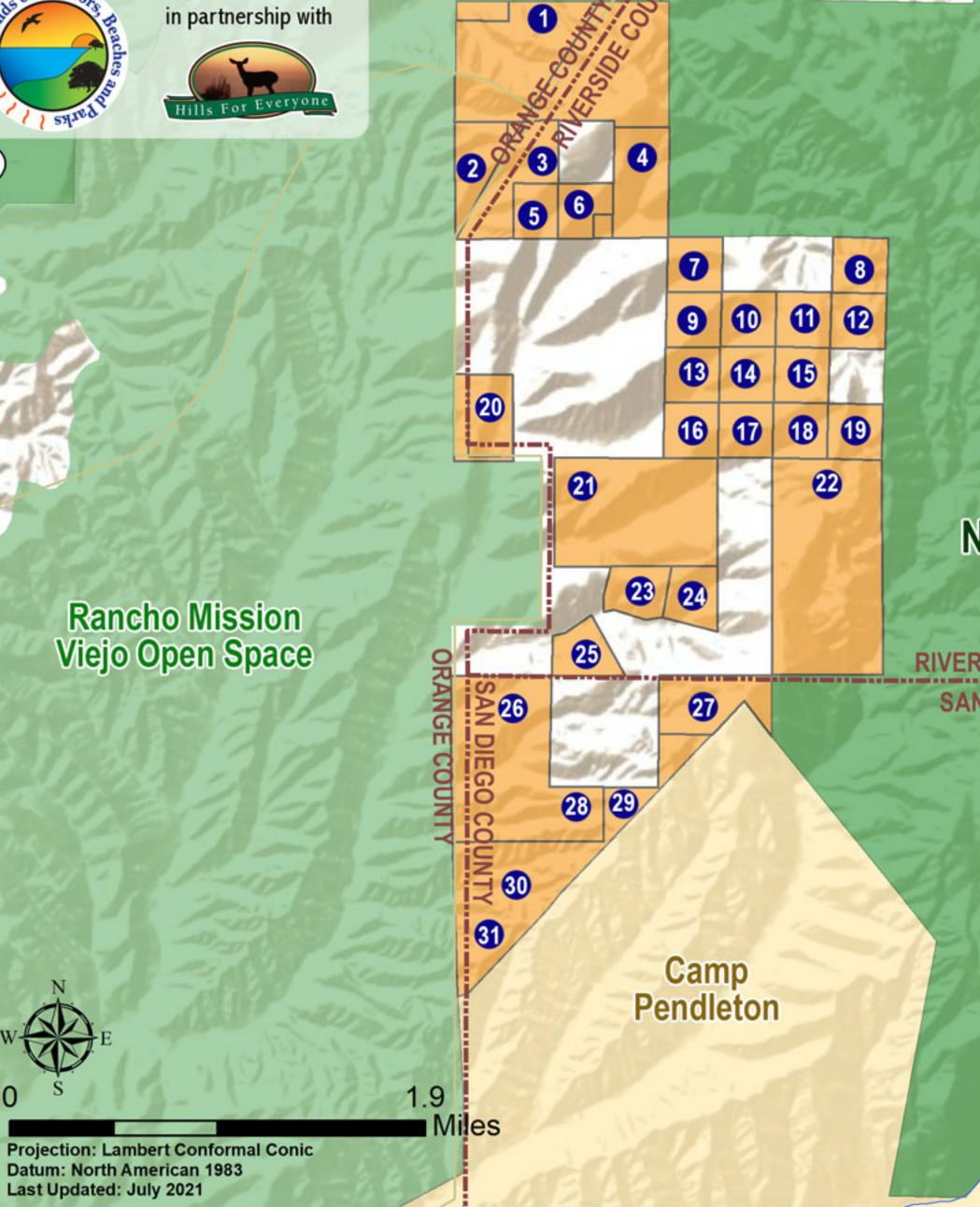




74

0





Foothills (South)

Cleveland **National Forest**

RIVERSIDE COUNTY SAN DIEGO COUNTY



PROPERTY LEGEND

#	Assessor's Number	Acreage	<u>#</u>	Assessor's Number
1	OC 125-150-45	147	16	RC 901-160-005
2	OC 125-150-38	52	17	RC 901-160-006
3	RC 901-140-016	48	18	RC 901-160-007
4	RC 901-140-009	82	19	RC 901-160-008
5	RC 901-140-012	33	20	RC 901-020-028
6	RC 901-140-007	35	21	RC 901-020-017
7	RC 901-150-004	41	22	RC 901-030-020
8	RC 901-150-001	41	23	RC 901-020-023
9	RC 901-150-005	41	24	RC 901-020-024
10	RC 901-150-006	41	25	RC 901-020-027
11	RC 901-150-007	41	26	SDC 101-010-01
12	RC 901-150-008	41	27	SDC 101-010-04
13	RC 901-160-004	41	28	SDC 101-010-05
14	RC 901-160-003	41	29	SDC 101-010-10
15	RC 901-160-002	41	30	SDC 101-010-08
			31	SDC 101-010-06
~~	· · · · · · · · ·			

OC = Orange County, RC = Riverside County, SDC = San Diego County

